## The Shaws of Karekare and Oratia

**Colin Davis** 

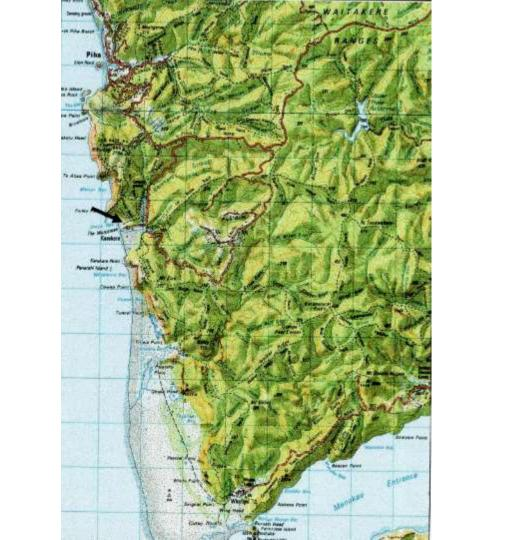




Silas Shaw

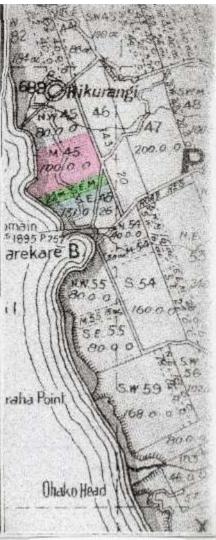


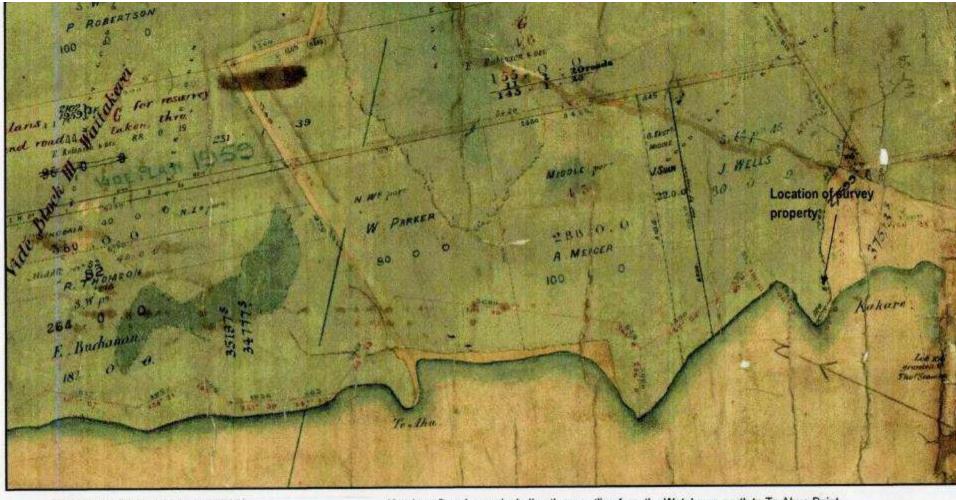
Hose Shaw (nee Bellingham) wife of Silas Shaw



STRUCTURE. GROWN GRANT In Leading When Land then ofhictorne with James - 1 - 53 1141225- X3 21 8-73 Bet Grant -de 1 " . 1115 do - the forwarded 1 . . 146 de de thighes 15.5 . 1 . - 156 de -de - 3 typic al well Betterd Subsofde 1104711 - 182 - de - - de - Napar - Karangahape Stonengen 115 our Johns 22 " " 210 24 5/3 30 843 Marlo. dark James 1 /31 de de A Hot Muses Sel of Sustains 98 799 . 22 - 208 Set 23. 30.8.73 \_ de-Beny buftier Townof ustorno 347 348 349 350 351. 1 . 54 35 6 9-13 wher albert Umanie · · · 40 4.2.74 13 5.75 M. pt 40 William Matartohe Step1-127\_10 ft- 130 A Allwendeling Warerette number 3 morpes 132 " " 19 25 1 7425 44 A Ed Blecklank, OKura 2 " " " 52 do -In Rehoi can John 1 328 . 102 de 27 28 No phostingency do 140 " " " 5000.274 Merhand The Kurang mpa 8. 45 92 - - 1467-4-48 Mr Endward Hahi

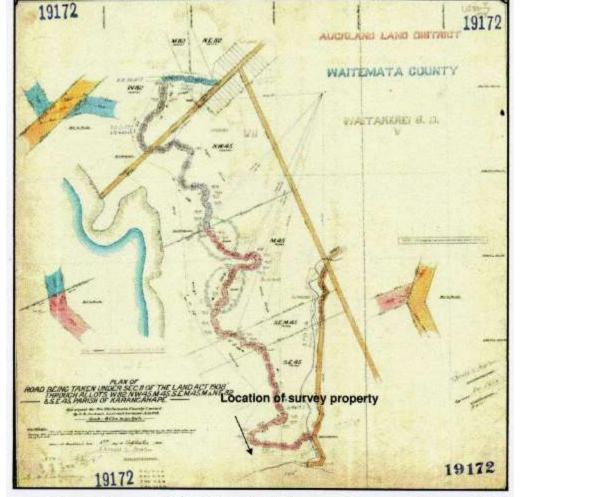







Part Survey Ordinance Plan SO886


Karekare Beach area including the coastline from the Watchman north to Te Ahua Point.



Survey Ordinance plan 19172 (1916), showing the Karekare coastal environment and surrounding hill country between the coast and Te Ahu Ahu Track.





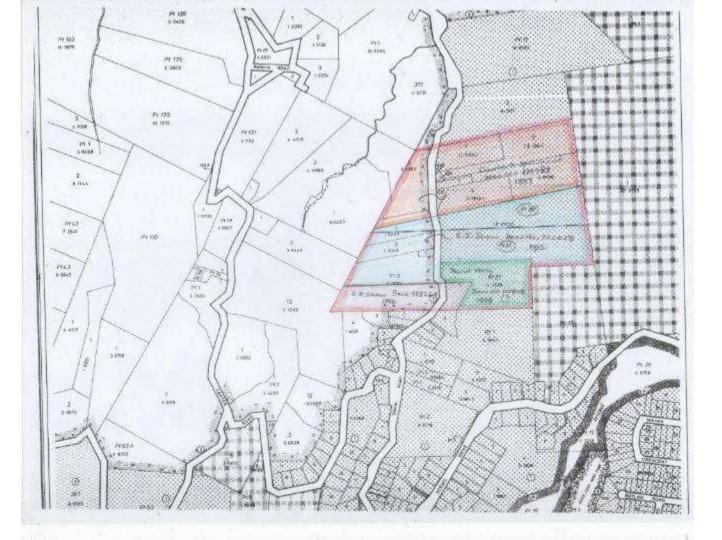




Charles Blomfield - Shaws Sawmill, Karekare



This Oud mys the langer Records for Regist atreat 10 11 m 3 of tebruary to the many ty to Beliveen Dung 19 to telinary 1881 (30 bigon of Andlower the Brown al de By Regular Dates 11 to bring 1881 De is tothing of the blace on the bolong of The Legglinage thouldare some of Paralog Sustander the John show of wanty to pass dagher of longe fratte the other parts to the settill Tomeseration of they am of one hundres and his founds faist, the said Danie Yathan byther John Show the recent whereof is hereback leager He the sais Day of talk any opening the power of vale a cof all other powership there to that his continues in a region Board Francisco Repolition to 10 cero Register Ho the hers 12 St Dock hereby gonwey and all and the sand proper than his heir along a property that pere or farest of law set wo sealand a force a series by as mean reme, I lightly acres more, or less wheated a habit of was kornets in the boundy of de a then a leave a letter ent foly which on Potunded on the North by lot blever have thousand frochest a fifty his two white tout by lot minutes swelve out to see the a fel aga from ty his ke and hip from the a refairly hoten a south by lot leverteen me thousand links a from aff get by lot verenteen lip hangers and sixty like on the outh again by a line where thousa sho his recognity the ego of the west by lots numbers seventy affects the thousand links intersect of from South to a heart up har wer light with a find de light of the Generally the margin hereof, with a let the who are Manges through belonging to hold the same into he the they his lying and affine for every nurther one expected have herento stuburite their rever





The Wedding of Charles Shaw and Margaret Little, 27 September 1899



